### THE UNIVERSITY OF TEXAS AT AUSTIN RADIONAVIGATION LABORATORY

#### Advances in GNSS Equipment

Todd Humphreys With Input From: Thomas Pany, Bernhard Riedl IFEN, Carsten Stroeber UFAF Larry Young, JPL David Munton, UT/ARL 2010 IGS Workshop, Newcastle Upon Tyne

### Q: What advances in GNSS receiver technology can the IGS exploit to improve its network and products?



THE UNIVERSITY OF TEXAS AT AUSTIN



## Outline

- Review conclusions from Miami 2008
- A look at commercial receiver state-of-the-art
- Advances in software receiver technology
  - DFE: The final front-end
  - The CASES receiver
  - The IFEN/UFAF SX-NSR receiver: Performance evaluation
- Not all observables are created equal

#### Summary

THE UNIVERSITY OF TEXAS AT AUSTIN

THE UNIVERSITY OF TEXAS AT AUSTIN



### Conclusions from Miami 2008

#### CONSIDERATIONS FOR FUTURE IGS RECEIVERS

#### TODD HUMPHREYS, LARRY YOUNG, AND THOMAS PANY

ABSTRACT. Future IGS receivers are considered against the backdrop of GNSS signal modernization and the IGS's goal of further improving the accuracy of its products. The purpose of this paper is to provide IGS members with a guide to making decisions about GNSS receivers. Modernized GNSS signals are analyzed with a view toward IGS applications. A schedule for minimum IGS receiver requirements is proposed. Features of idealized conceptual receivers are discussed. The properlets for standard commercial receivers and for software-defined GNSS receivers are examined. Recommendations are given for how the IGS should proceed in order to maximally benefit from the transformation in GNSS that will occur over the next teade.

#### 1. INTRODUCTION

There are two reasons why it makes sense for the IGS to study GNSS receivers that will be integrated into its network in the coming years. First, the new GNSS signals that will come on line over the next decade will render current IGS receivers obsolete, so it is prudent to examine receiver options going forward. Second, the push to improve the accuracy of IGS products beyond current limits demands greater accuracy in the models used to describe receiver measurements. As a result, the IGS must demand from vendors more transparency into receiver firmware or adoption of user-specified algorithms.

This paper considers future IGS receivers from four different points of view. Section 2 looks at modernized GNSS signals and their benefits for the IGS. Section 3 surveys the range of expected receiver capability. Section 4 considers current and future commercial geodetic-quality receivers. Section 5 considers software GNSS receivers as an alternative to less reconfigurable traditional receivers. Section 6 lays out the authors' recommendations to the IGS.

#### 2. Signals and Performance

GPS modernization is underway. Six signals are currently being broadcast from modernized GPS satellites; a seventh signal is scheduled for on-orbit transmission before the end of 2008. Of the six current signals, two are the new military signals, M1 and M2, which cannot be tracked by unauthorized receivers. The other four are the C/A signal at L1 (1575.42 MHz) and the L2C signal at L2 (1227.6 MHz), which can be tracked using open codes, and the two encrypted P(Y) signals transmitted at both L1 and L2, which can be tracked by unauthorized receivers only if the receivers employ codeless or semicodeless correlation techniques. The seventh signal, a broadband civil signal, will be broadcast at L5 (1176.45 MHz). Another civil signal, L1C at L1, will be available with the first GPS III satellites.

The rollout schedule shown in Fig. 1 reflects an optimistic estimate of L2C and L5 availability. The 18 L2C-capable satellites already on orbit or manifested for launch, of which 10 are also L5-capable, offer exciting near-term opportunities to improve ICS products.

The GLONASS constellation transmits four signals roughly corresponding to GPS C/A, P(Y) (L1), L2C, and P(Y) (L2), although at distinct carrier frequencies somewhat displaced from L1 and L2.

Todd Humphreys is with the Sibley School of Mechanical and Aerospace Engineering, Cornell University, Email:(tch25@cornell.edu).

Larry Young is with NASA's Jet Propulsion Laboratory, Email:(Lawrence,E.Young@jpl.nasa.gov). Thomas Pany is with University FAF Munich, Email:(thomas.pany@unibw.de). 2008 IGS Workshop, Miami Beach, FL.

- Many excellent commercial RXs to choose from
- All major manufacturers have road maps toward all-in-view capability
- Pseudorange and phase measurement error statistics are heterogeneous and illdefined, impairing IGS products
- Software receivers show promise but have not been vetted



THE UNIVERSITY OF TEXAS AT AUSTIN



# The Super Receiver



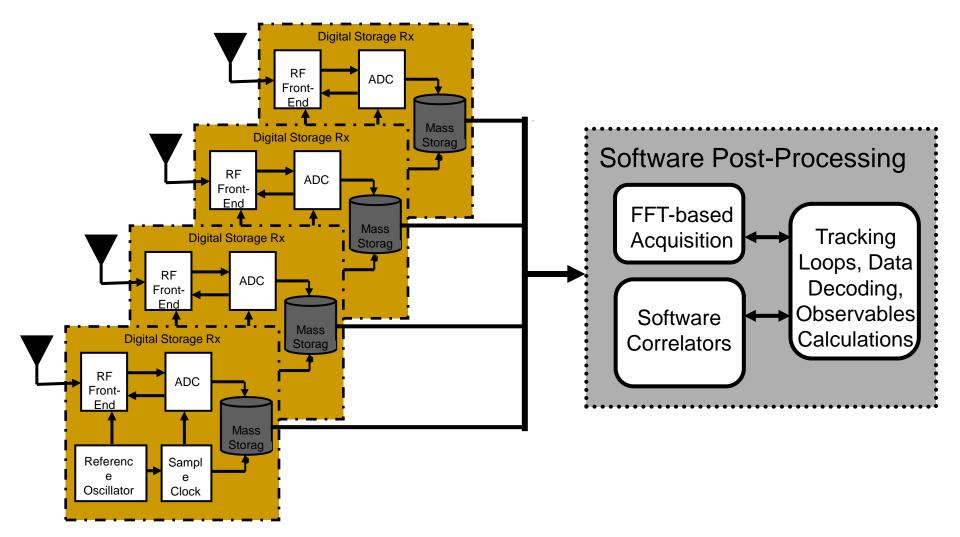
- Tracks all open signals, all satellites
- Tracks encrypted signals where possible
- Well-defined, publicly disclosed measurement characteristics (phase, pseudorange, C/No)
- RINEX 3.00 compliant
- Completely user reconfigurable, from correlations to tracking loops to navigation solution
- Internal cycle slip mitigation/detection
- Up to 50 Hz measurements
- Internet ready; signal processing strategy reconfigurable via internet
- Low cost



THE UNIVERSITY OF TEXAS AT AUSTIN



#### The Ultra Receiver






THE UNIVERSITY OF TEXAS AT AUSTIN



# Commercial Receiver Offerings (2008)






THE UNIVERSITY OF TEXAS AT AUSTIN



# Commercial Receiver Offerings (2010)

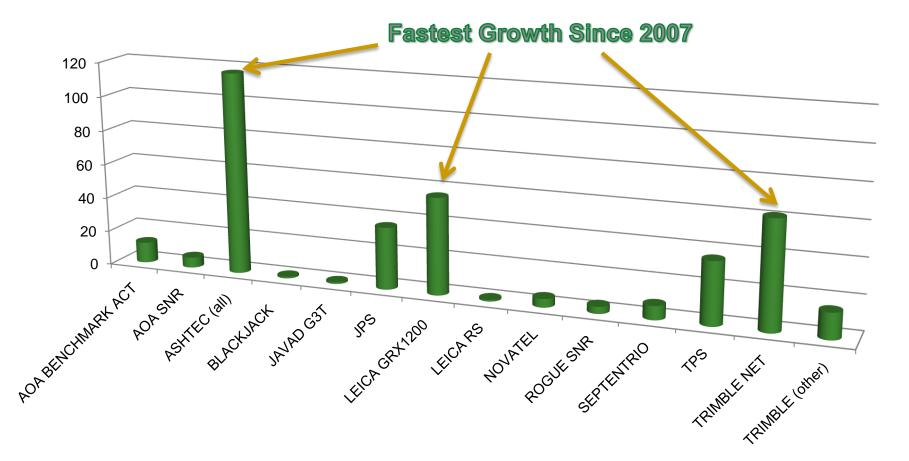




THE UNIVERSITY OF TEXAS AT AUSTIN



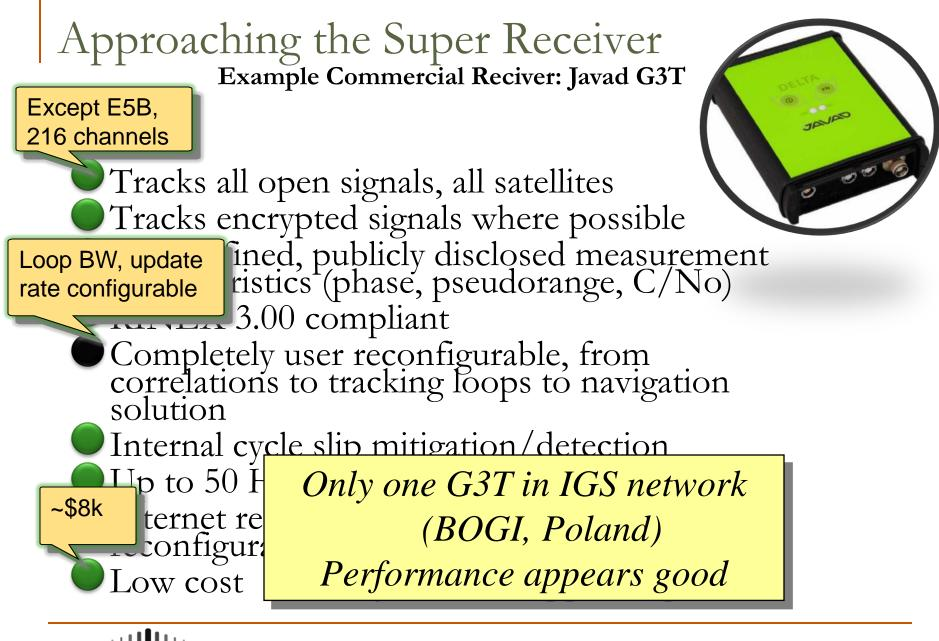
# Receiver Type Distribution (June 2010)





THE UNIVERSITY OF TEXAS AT AUSTIN





THE UNIVERSITY OF TEXAS AT AUSTIN



What Starts Here Changes the World

RADIONAVIGATION LABORATORY

# Outline

- Review conclusions from Miami 2008
- A look at commercial state-of-the-art
- Advances in software receiver technology
  - DFE: The final front-end
  - The CASES receiver
  - The IFEN/UFAF SX-NSR receiver: Performance evaluation
- Not all observables are created equal

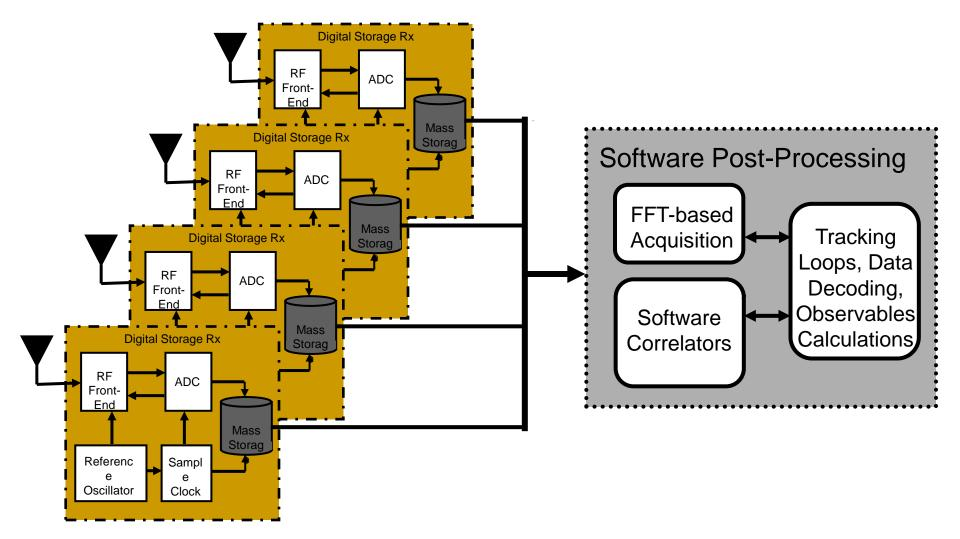
#### Summary



THE UNIVERSITY OF TEXAS AT AUSTIN What Starts Here Changes the World



### Recall: The Ultra Receiver

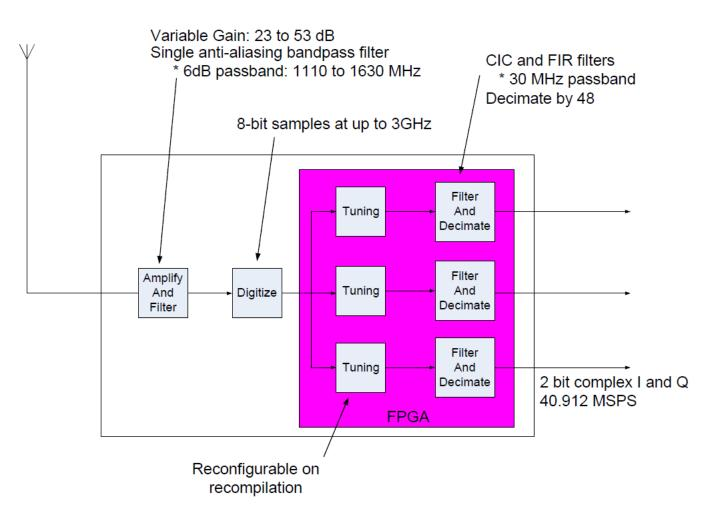




THE UNIVERSITY OF TEXAS AT AUSTIN



# The ARL:UT Digitizing Front End

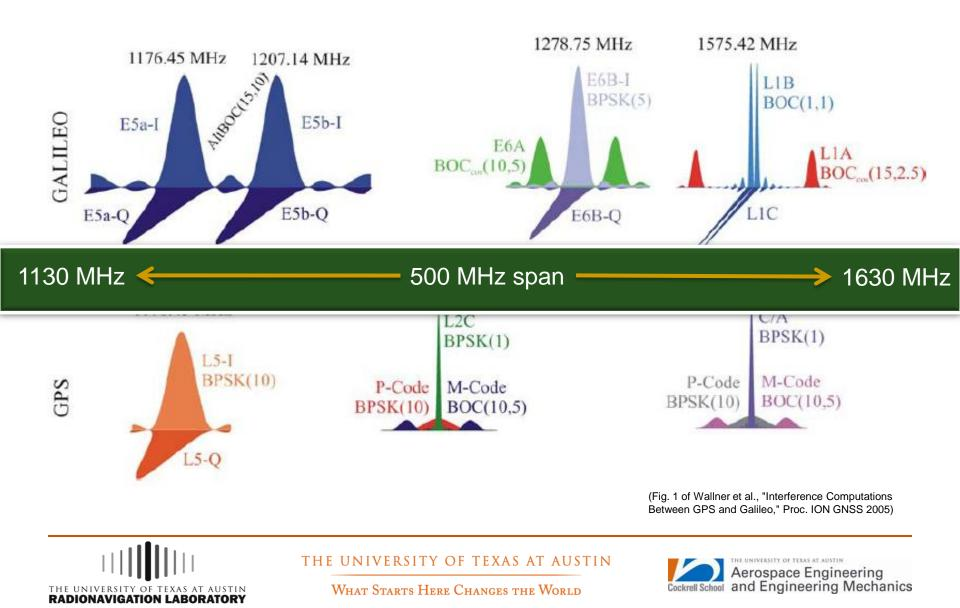




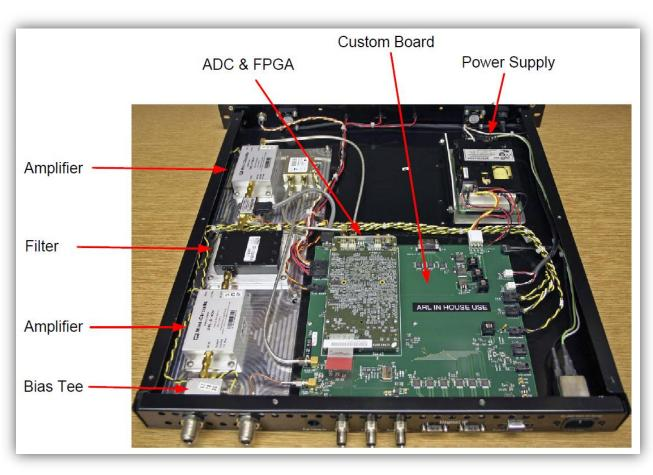
THE UNIVERSITY OF TEXAS AT AUSTIN



# The ARL:UT Digitizing Front End



# The ARL:UT Digitizing Front End



- 500 MHz bandwidth
- Single RF signal path and ADC substantially eliminates inter-signal instrument biases
- Temperature-stabilized signal conditioning chain
- Open-source design, as with GPSTk
- Debut at ION GNSS 2010



THE UNIVERSITY OF TEXAS AT AUSTIN



## UT/Cornell/ASTRA CASES SwRx





THE UNIVERSITY OF TEXAS AT AUSTIN



# UT/Cornell/ASTRA CASES SwRx



- Dual-frequency narrowband
- Completely software reconfigurable
- Antarctic deployment 2010
- Space deployment 2012 (as occultation sensor)

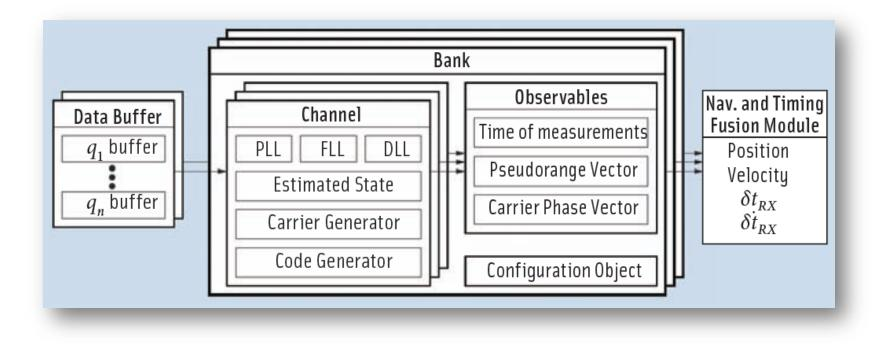




#### THE UNIVERSITY OF TEXAS AT AUSTIN



## CASES Multi-System Receiver Bank

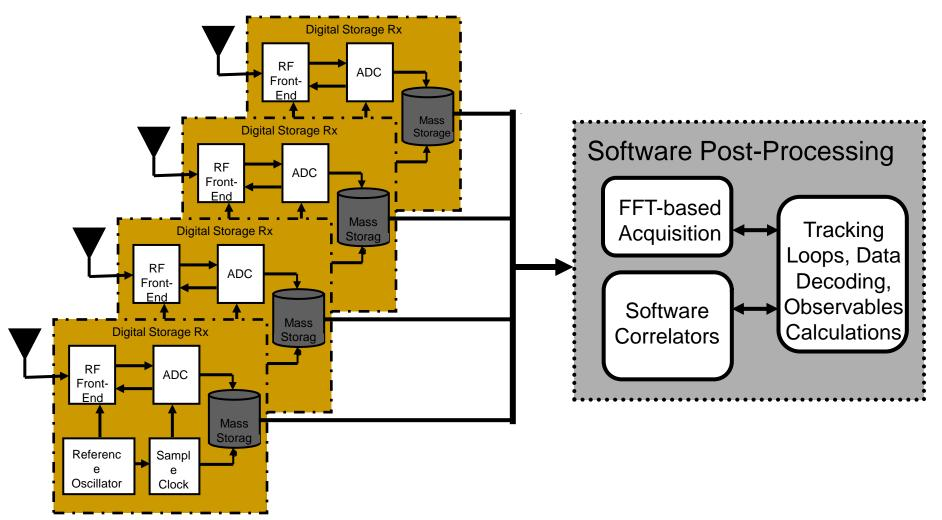




THE UNIVERSITY OF TEXAS AT AUSTIN



# Approaching the Ultra Receiver

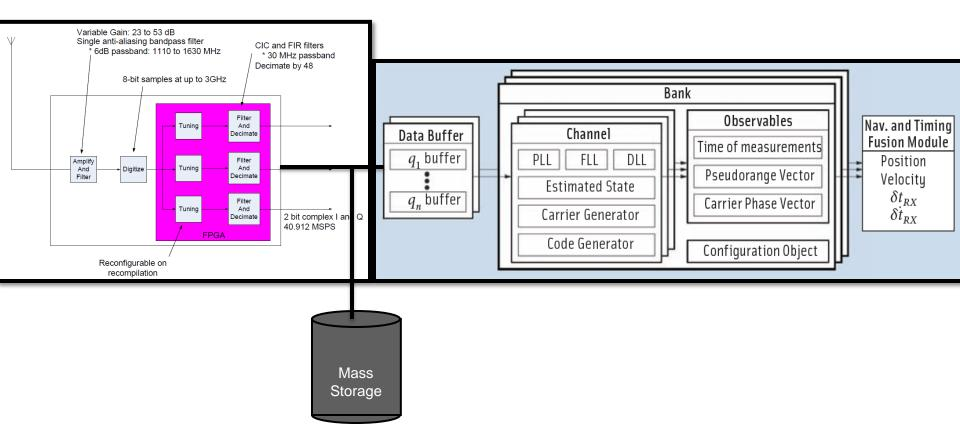




THE UNIVERSITY OF TEXAS AT AUSTIN



# Approaching the Ultra Receiver

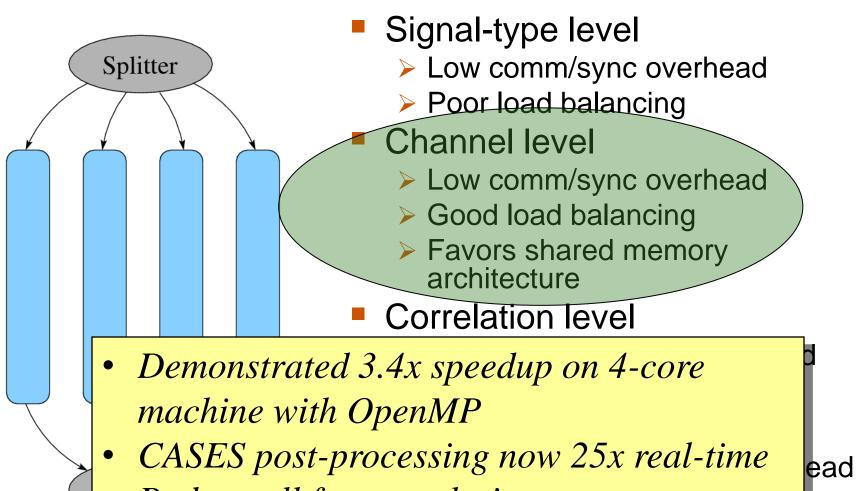




THE UNIVERSITY OF TEXAS AT AUSTIN

Cockrell School and Engineering Mechanics

# Multicore GNSS Processing



• Bodes well for reanalysis

RADIONAVIGATION LABORATOR

THE UNIVERSITY OF TEXAS AT AUSTIN



#### **UFAF SwRx Evaluation (Carsten Stroeber)**

Running since	End 2007
Current Signals	GPS L1 C/A, L2C (CM+CL), L5 Giove A+B SBAS
Frontend	Fraunhofer, (IFEN possible)
Longest running time without external reset	>10 days
Longest running time with external reset	>1 month

http://www.unibw.de/lrt9\_3

#### **Annotations:**

- External reset denotes automatic restart of the receiver via script program
- Reference station was on a productive system simultaneously employing monitoring algorithms -> priority was not only given to long time stability
- Currently Glonass is in test mode
- Dedicated software receiver reference station (GPS L1, L2 only) intended for long run stability is in test phase

#### Advantages

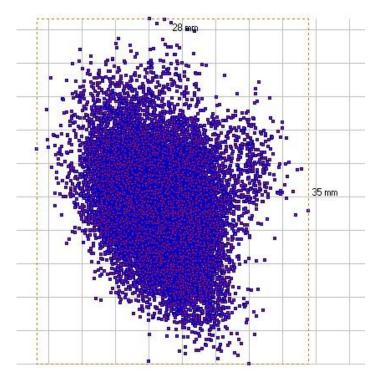
- Extensive data analysis possible at measurement time
  - e.g. instantaneous monitoring for signal distortions with access to "low" level measurements i.e. signal sample data
- Software receiver is "independent" from utilized hardware



THE UNIVERSITY OF TEXAS AT AUSTIN



#### **UFAF SwRx Evaluation**



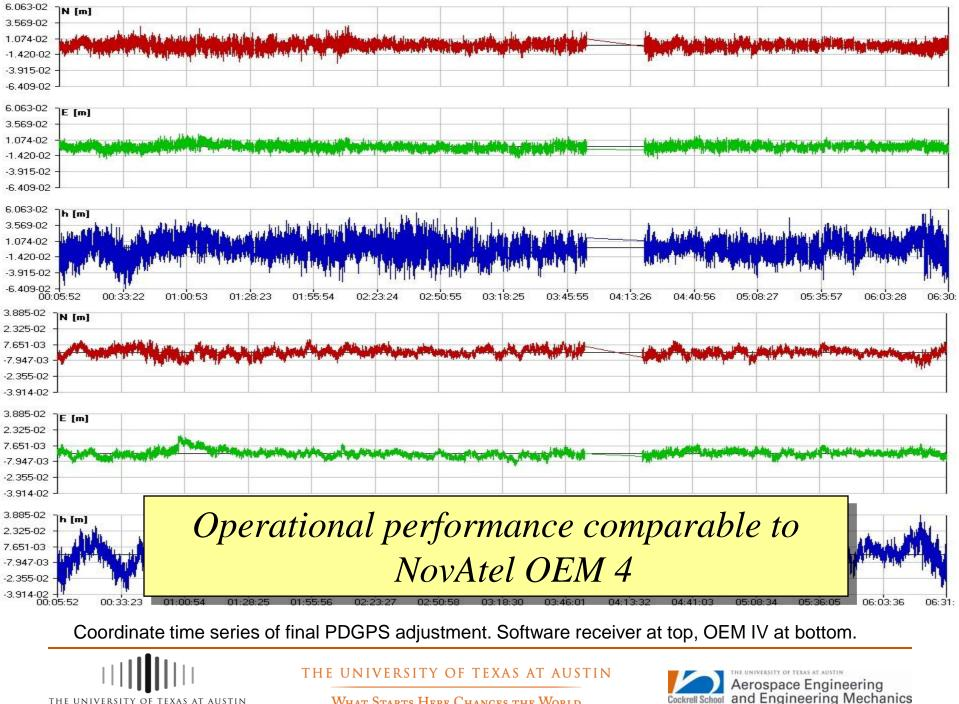
Horizontal scatter plot of final PDGPS adjustment at highest temporal resolution with bounding box (upward: north; right: eastward).

Date	DoY 170, Year 2007
Analysis Software	PrePos GNSS Suite
Measurements	GPS L1
Number observations (double differences)	128614
Duration	405 min
Data deleted due to cycle slips	2% (for OEM 4 receiver 1%)
Standard deviation position	X 5.2mm Y 3.7mm Z 6.1mm



THE UNIVERSITY OF TEXAS AT AUSTIN





WHAT STARTS HERE CHANGES THE WORLD

THE UNIVERSITY OF TEXAS AT AUSTIN RADIONAVIGATION LABORATORY

Cockrell School

#### **UFAF SwRx Evaluation**

#### Drawbacks, suggested directions

- Complex interaction between PC hardware, working system, additional applications and software receiver e.g.:
  - USB access is controlled by working system (drivers ...) -> buffering needed
  - Additional applications starts unmeant, process time consuming action e.g. disk defrag -> additional applications must be deleted or configured too
- Short-time internal processing load peaks due to frequently simultaneous execution of extensive tasks -> 2 strategies:
  - For reference station no "real" real-time needed -> use already existing buffering
  - Adapt configuration to PC hardware and use high power hardware
- Free configurability leads to a big error source given by non optimal or wrong configuration -> in reference station mode this is relaxed due to fixed configuration



THE UNIVERSITY OF TEXAS AT AUSTIN



# Outline

- Review conclusions from Miami 2008
- A look at commercial state-of-the-art
- Advances in software receiver technology
  - DFE: The final front-end
  - The CASES receiver
  - The IFEN/UFAF SX-NSR receiver: Performance evaluation
- Not all observables are created equal

#### Summary



THE UNIVERSITY OF TEXAS AT AUSTIN





**IGS Workshop** 



#### Implementing a Pseudorange Reading Standard with the SX-NSR

Thomas Pany, Bernhard Riedl

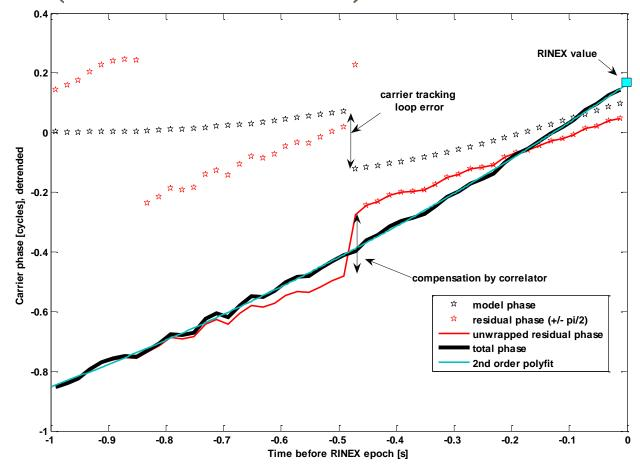
IFEN GmbH

Toward a Standardized Carrier Phase and Pseudorange Measurement Technique

- Different receiver manufacturers use proprietary (code/carrier) measurement definitions
- Standard proposed by L. Young at last IGS workshop based on the US patent no. 4,821,294 (Thomas, Jr., Caltech)
- Goal: to have <u>stochastically independent</u> code/carrier observations with a <u>well understood</u> observation principle
- Use SX-NSR software receivers API for a prototype implementation

#### Illustration (Carrier Phase)

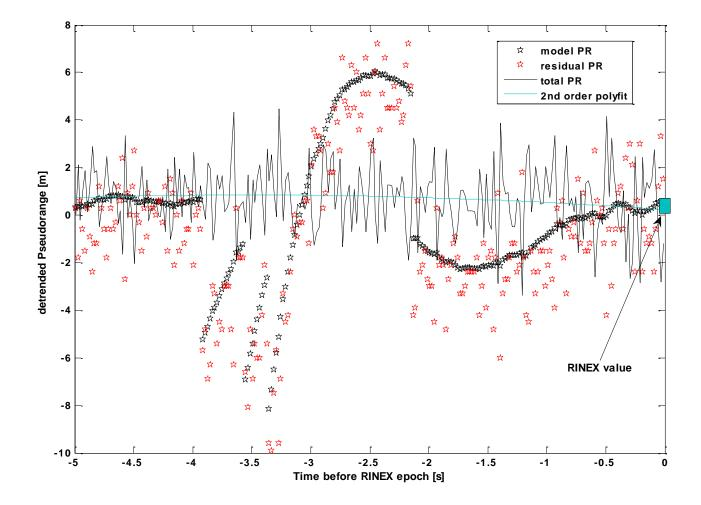
GPS C/A PRN13 Week 1570, sec ~ 234179, NavPort-2 Frontend with OCXO



- 'Verification' that correlator based observations are truly independent
- Download: C++ source code and exemplary data (GPS L1, Galileo E1/E5a) at www.ifen.com

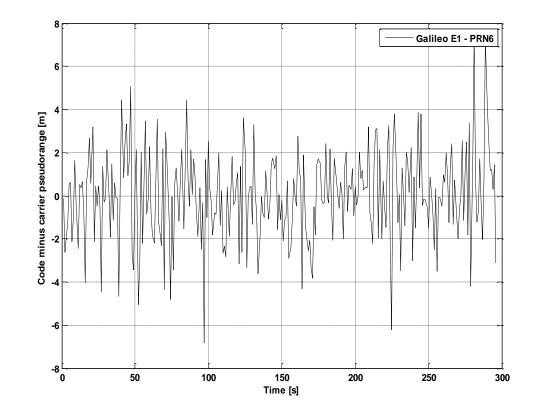
### Illustration (Pseudorange)

GPS C/A PRN13 Week 1570, sec ~ 234179, NavPort-2 Frontend with OCXO



# Evaluating the Example

- Code minus carrier analysis shows that data is statistically independent
- Discriminators cancel time correlation caused by the low bandwidth (0.1 -0.25 Hz) tracking loops
- Phase discriminiator unwrapping together with FLL tracking gives valid carrier ranges



# Summary

- Q: What advances in GNSS receiver technology can the IGS exploit to improve its network and products?
  - A1: Commercial receivers are approaching the "Super Receiver": nearing all-GNSS-signals tracking, reconfigurable, low-cost
  - A2: 500-MHz digitizing open-design front-end captures all current and planned GNSS signals, substantially eliminates inter-signal RX biases
  - A3: 500-MHz front-end + Multi-system SwRx + Multi-core processing + data buffering → Ultra Receiver
  - A4: SwRx performance comparable to commercial geodetic RXs (but not yet as reliable)
  - A5: Receiver APIs offer path for measurement standardization (e.g., IFEN SX-NSR)



THE UNIVERSITY OF TEXAS AT AUSTIN What Starts Here Changes the World

